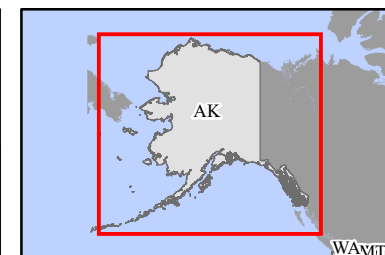
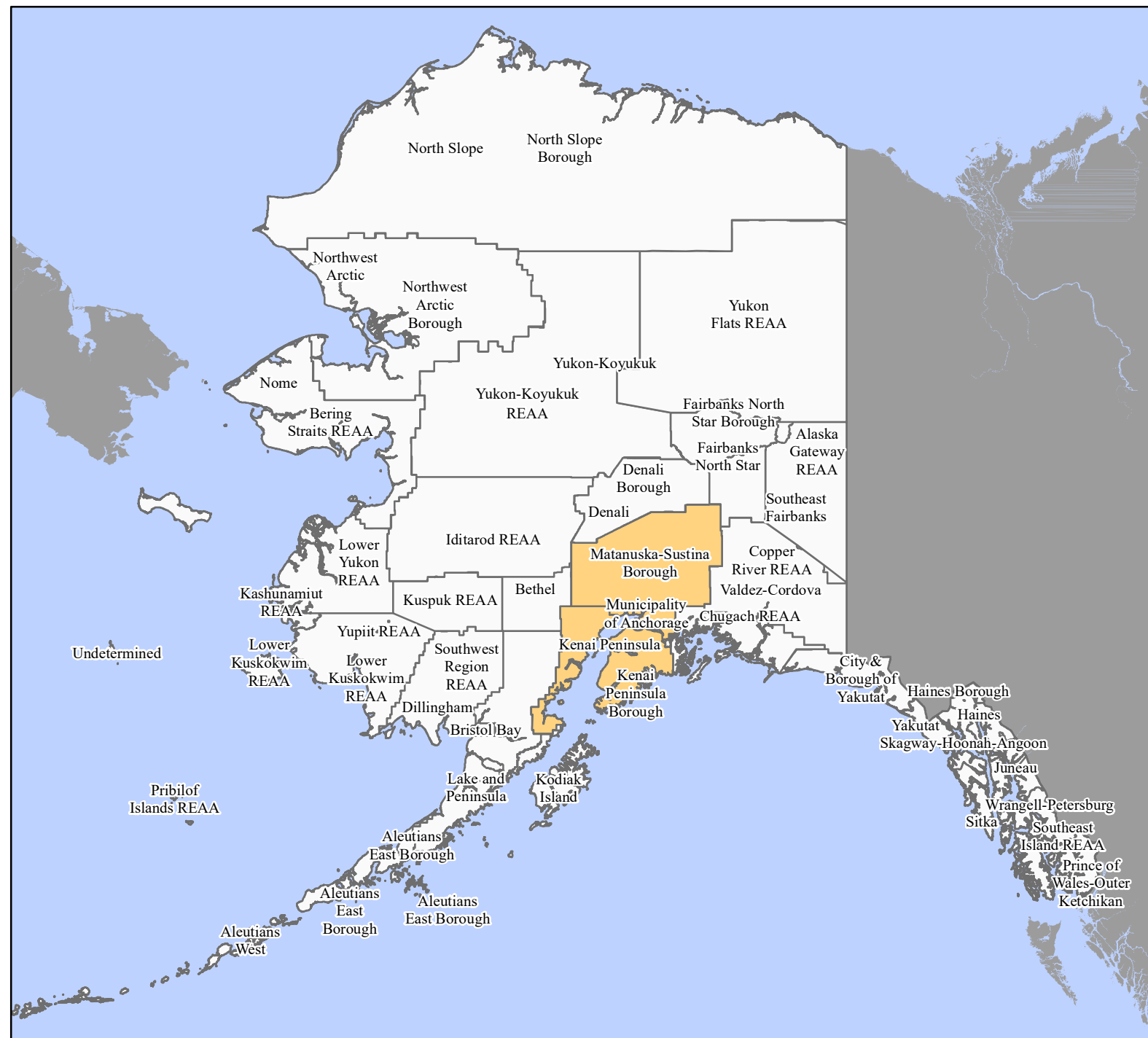


# FEMA-3410-EM, Alaska Disaster Declaration as of 11/30/2018



FEMA



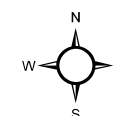
## Data Layer/Map Description:

The types of assistance that have been designated for selected areas in the State of Alaska.

All designated areas in the State of Alaska are eligible to apply for assistance under the Hazard Mitigation Grant Program.

## Designated Counties

- No Designation
- Public Assistance (Category B)



0 175 350 525 700  
Miles

## Data Sources:

FEMA, ESRI;  
Initial Declaration: 11/30/2018  
Disaster Federal Registry Notice: 11/30/2018  
Datum: WGS 1984  
Projection: Mercator Auxiliary Sphere