
# FEMA-4537-DR, American Samoa Disaster Declaration as of 03/11/2021

American

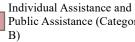
Samoa





Data Layer/Map Description: The types of assistance that have been designated for selected areas in the U.S. Territory of American Samoa.

### **Designated Counties**



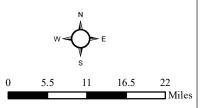
Public Assistance (Category

## Individual Assistance:

Individual Assistance limited to COVID-19 Funeral Assistance under Other Needs Assistance in all areas in the U.S. Territory of American Samoa.

## **Public Assistance:**

Emergency protective measures (Category B), not authorized under other Federal statutes, including direct federal assistance, for all areas in the U.S. Territory of American Samoa.



### **Data Sources:** FEMA, ESRI;

Initial Declaration: 04/17/2020 Disaster Federal Registry Notice: Amendment #3: 03/11/2021 Datum: American Samoa 1962 Projection: Transverse Mercator

MapID 097130f345f0418200047hqprod