FEMA-4511-DR, Northern Mariana Isl Disaster Declaration as of 03/11/2021 W FEMA



Farallon De Pajaros

East Island

Asuncion Island

Agrihan

Pagan

Alamagan

Guguan

Zealandia Bank

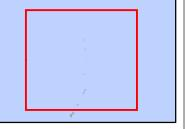
Sarigan

Anatahan

Farallon De Medinilla



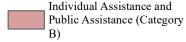
Rota



Data Layer/Map Description:

The types of assistance that have been designated for selected areas in the Commonwealth of the Northern Mariana Islands.

Designated Counties

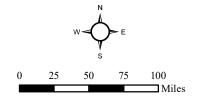


Individual Assistance:

Individual Assistance limited to the Crisis Counseling Program and COVID-19 Funeral Assistance under Other Needs Assistance for all islands in the Commonwealth of the Northern Mariana Islands.

Public Assistance:

Emergency protective measures (Category B), including direct federal assistance, for all islands in the Commonwealth of the Northern Mariana Islands.



Data Sources:

FEMA, ESRI;

Initial Declaration: 04/01/2020 Disaster Federal Registry Notice: Amendment #4: 03/11/2021

Datum: WGS 1984 Projection: Mercator