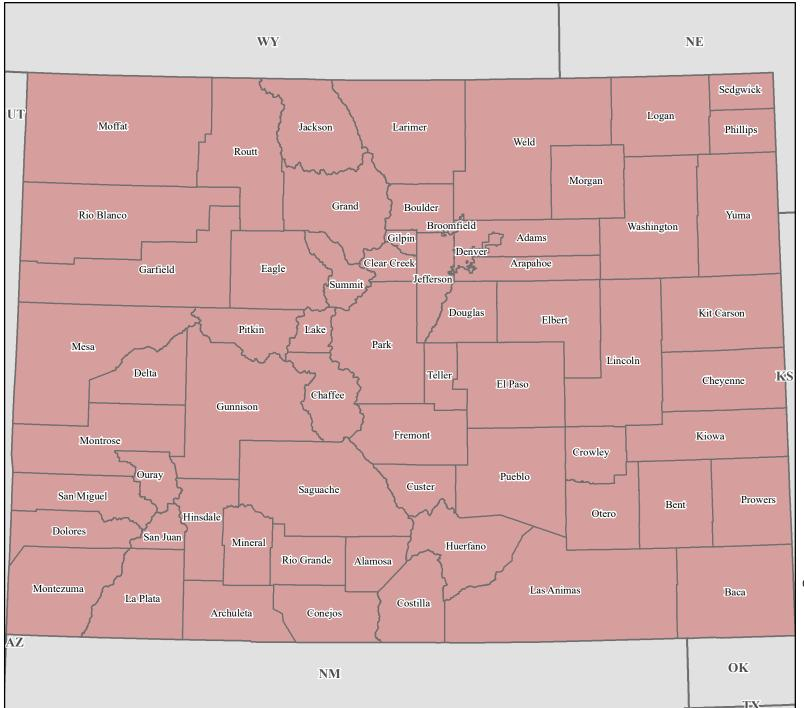
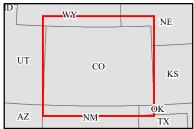
# FEMA-4498-DR, Colorado Disaster Declaration as of 04/30/2020







### Data Layer/Map Description:

The types of assistance that have been designated for selected areas in the State of Colorado.

## **Designated Counties**

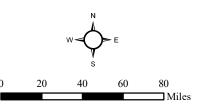
Individual Assistance and Public Assistance (Category B)

#### **Individual Assistance:**

Individual Assistance limited to the Crisis Counseling Program in all areas in the State of Colorado.

#### **Public Assistance:**

Emergency protective measures (Category B), including direct federal assistance, for all areas in the State of Colorado.



#### **Data Sources:**

FEMA, ESRI;

Initial Declaration: 03/28/2020
Disaster Federal Registry Notice:
Amendment #1: 04/30/2020
Datum: North American 1983
Projection: Lambert Conformal Conic